

DISTRICT JIND

LAYOUT PLAN OF UNAUTHORIZED COLONY
NEAR AMARHARI VILLAGE
IN THE REVENUE ESTATE OF VILL AMARHARI & JIND
TEH. AND DIST. JIND

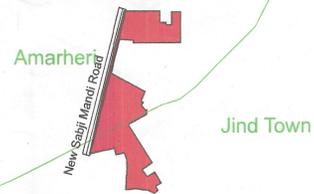
KHASRA NO

Amarhari

Amarhari
0//1205min,1206min,1207min,1209min,1210/1min,1210/2min,
Jind
71//13min,14min,27min, 72//26min,32min

Municipal Engineer
Municipal Council, Jind

KEY PLAN



DETAILS OF UNAUTHORIZED COLONY

Sr. No.	Parameter Name	Description			
1	Colony name	Unnamed Colony			
2	Area	3.68 Acres			
3	Location of the colony	Near New Sabji Mandi Road			
4	Municipal Limits Boundary (MC STATUS):	(i) Within MC	No		
		(ii) Outside MC	No		
		(iii) Partial MC	Yes		
5	Type of Colony and use (in %)	Area (%)	Area(Acres)	Area(Sq/M)	
		Residential	51%	1.892	7656.924
		Vacant + Open	8%	0.277	1121.019
		Road	36%	1.342	5431.074
		Commercial	5%	0.168	679.896
		Industrial	0.00	0.00	0
6	Name of Revenue Estate	Amarhari & Jind Town			
	District Name	Jind			
7	Name of Controlled Area	CA MC Town of Jind			
8	Urban Area	Jind			
9	Year of establishment	2010			
10	Total No. of Plots	48			
11	No. of Constructed Plots(Residential+Commercial+Industrial)	42+1+0=43			
12	Number of vacant plots	5			
13	Number of families residing in the colony	42			
14	Does the colony have street light?	No			
15	Does the colony have Electric Line	Yes			
16	Does the colony have HT Line	No			
17	Does the colony have water supply through pipelines?	No			
18	Does the colony have underground sewerage facility?	No			
19	Does the colony have Park or Open space	No			
20	Road type on Colony (Kuccha/Pucca)	Kuccha & Pucca			
21	Different roads (in meters)	Road Width	Length (in mtrs)		
		Pucca Road	4.0 M to 6.0 M	243.32 M	
	Kuccha Road	6 M	70.86 M		
22	Minimum Road Width	4 M			
23	Area of the community site(in acres)	No			
24	Is the RWA registered	No			
25	Additional Information, if any	No			
26	Name of Electric Substation	DHBVN			

DRG. NO D.T.P. (J) 1367/2022 DT. 10/03/2022

LAYOUT PLAN CHECKED AND VERIFIED AT SITE BY:

PATWARI :

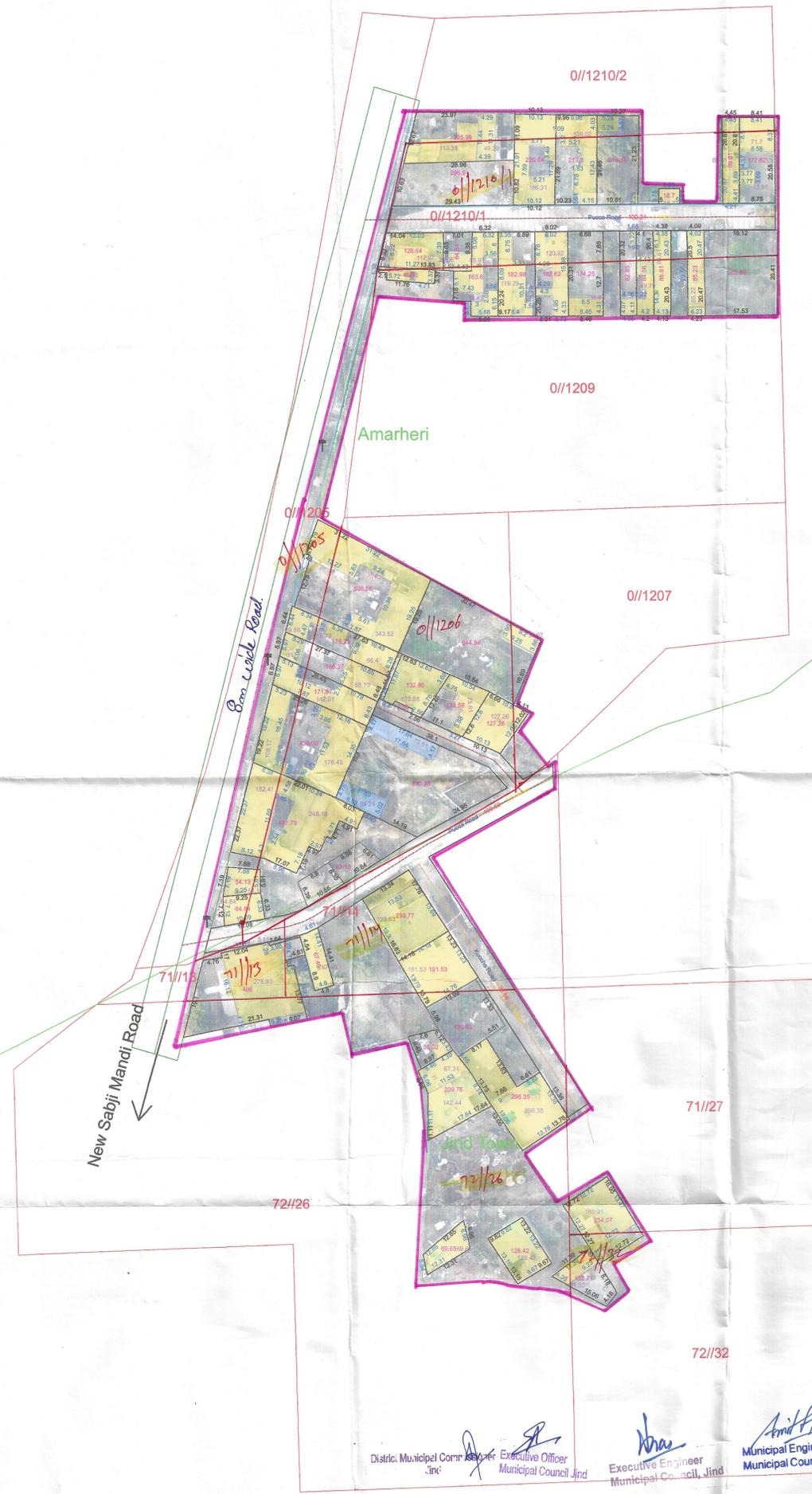
JUNIOR ENGINEER: FI

JUNIOR DRAFTSMAN :

DISTRICT TOWN PLANNER :

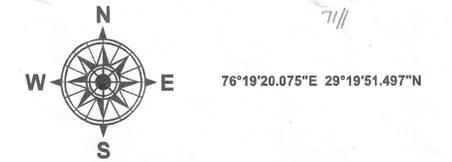
SENIOR TOWN PLANNER :

OFFICE OF DISTRICT TOWN PLANNER , JIND
TOWN & COUNTRY PLANNING DEPTT, HARYANA



This layout plan of unauthorised colony is approved and notified by the Government vide notification no. 04/42/2023 - 2C1 dated 6th October, 2023. The same be scanned for uploading on the web portal.

PE
Consultant/PE
ATP



LEGEND

- Airport
- Electric Pole
- Hospital
- Manhole
- Mobile Tower
- Mosque
- School/College (Exclude)
- Solar Pole
- Street Light
- Temple
- Transformer
- HT line
- Kuccha Road
- Pucca Road
- Major Road Line
- Drainage
- Sewerage Storm water
- Kuccha Road Polygon
- Pucca Road Polygon
- Residential
- Commercial (Exclude)
- Industrial
- Plot Boundary
- Vacant Land
- Park
- Colony Boundary
- Khasra Boundary
- Revenue Estate Boundary
- Mustil Boundary
- District Boundary

NOTE:-
 * ALL DIMENSIONS ARE IN METERS AND AREA IN SQUARE METERS.
 * AREA OF RESIDENTIAL BUILDINGS IS INDICATED THROUGH PINK COLOUR.
 * AREA OF PLOT BOUNDARY AND VACANT LAND IS INDICATED THROUGH PURPLE COLOUR.

SCALE : 1 CM = 10 M

DRONE SURVEY AND LAYOUT PLAN PREPARED BY:



District Municipal Commissioner Executive Officer
Municipal Council, Jind
Executive Engineer
Municipal Council, Jind
Municipal Engineer
Municipal Council, Jind

Checked	Surveyor	Scale-
DrawBy:		Sheet A0
DrawIn:	UC-31A	Sheet No. RevNo.